FLOOD RISK ASSESSMENT

ΑT

KESHCARRIGAN CO. LEITRIM



Prepared for

Leitrim County Council

Prepared by

Traynor Environmental Ltd

Reference Number

23.387TE

Date of Issue

12th October 2023



Belturbet Business Park,
Creeny.
Belturbet,
Co Cavan
T: + 353 49 9522236
E: nevin@traynorenv.com
www.traynorenvironmental.ie







Issue	Date	Details	Prepared by	Checked/Approved by
1	12 th October 2023	Final	Killian Bannon	Nevin Traynor
			Environmental	Environmental Scientist
			Consultant	

Project Title: Flood Risk Assessment

Client: Leitrim County Council

Office Reference: 23.434 TE

Status: Final

Date: 12th October 2023

Technical Reviewer Signature	
Nos Trapar	
Nevin Traynor	
Environmental Scientist	
Date: 12 th October 2023	

Traynor Environmental
Belturbet Business Park

Creeny

Belturbet

Co. Cavan

H14AY94

Tel: 049 9522236

Email: info@traynorenvironmental.ie

[©] This Report is the copyright of Traynor Environmental Ltd. Any unauthorized reproduction or usage by any person other than the addressee is strictly prohibited.

CONTENT

1.0	INTRO	DDUCTION	4
	1.1	Flood Risk Management Guidelines (2009)	4
	1.2	Methodology	4
	1.3	Stages of the Flood Risk Assessment	5
	1.4	Development Plans and Policy Context	5
2.0	SITE D	ESCRIPTION & LOCATION	6
	2.1	Site description	6
	2.2	Development proposals	6
	2.3	Site levels & topographical survey	8
3.0	GEOL	OGY & HYDROGEOLOGY	9
	3.1	Soils	9
	3.2	Hydrology	9
	3.3	Affected Water bodies	10
4.0	FLOO	DING HISTORY	12
	4.1	Published information	12
	4.2	Historical OSI Maps.	12
	4.3	OPW National Flood Hazard Mapping	13
	4.4	OPW Flood Mapping	13
	4.5	CFRAM Fluvial Flood Risk Map	14
	4.6	National Indicative Fluvial – Mid Range Future Scenario	14
	4.7	National Indicative Fluvial – High Range Future Scenario	15
5.0	ASSES	SSMENT OF FLOODING MECHANISMS	16
	5.1	Preamble	16
	5.2	Initial assessment	16
	5.3	Flood mechanisms	16
	5.4	Benefiting lands	18
	5.5	Flood risk zones	18
	5.6	Zone Area of the Site	19
6.0	SPR N	NODEL	20
7.0	DESIG	SN FLOOD LEVEL	21
8.0	SUMN	MARY OF FINDINGS AND RECOMMENDATIONS	21
	8.1	Flood risk to proposed developments	21
	8.2	Flood risk to adjacent developments	21
	8.3	Design considerations/Mitigation Measures	21
	8.4	Access and Egress	21
9.0	CON	CLUSION	22
APPE	NDIX A	- TOPOGRAPHICAL SURVEY	23
APPE	NDIX B -	- GROUNDWATER FLOOD MAP	25
APPE	NDIX C	- NATIONAL INDICATIVE FLUVIAL – MID RANGE FUTURE SCENARIO	27
APPE	NDIX D-	NATIONAL INDICATIVE FLUVIAL – MID RANGE FUTURE SCENARIO	29

1.0 INTRODUCTION

Traynor Environmental Ltd have been appointed to carry out a site-specific flood risk assessment for the proposed development at Keshcarrigan, Co. Leitrim.

The proposed development will consist of the construction of 4 no. 1 bed apartments (2 no. ground floor + 2 no. first floor) in one single block. Planning also pertains to connections to existing foul main, watermain and surface water discharge and all ancillary and associated works.

1.1 Flood Risk Management Guidelines (2009)

As per the Flood Risk Management Guidelines (2009), where flood risk may be an issue for any proposed development, a flood risk assessment (FRA) should be carried out that is appropriate to the scale and nature of the development and the risks arising. The flood risk assessment outlined herein is intended to be sufficiently detailed to quantify the risks and effects of any flooding, necessary mitigation measures, together with recommendations on how to best manage any residual risks.

As per the document 'The Planning System and Flood Risk Management (2009)' the flood risk assessment will consist of the following sections:

- Site description
- Site layout
- S-P-R model; sequential approach; justification test
- Determination of flood level
- Mitigation measures
- Conclusions

Traynor Environmental carried out site inspections on 15th August 2023. The inspection consisted of a walkover and visual inspection of the site and in the vicinity of the site.

1.2 Methodology

The methodology used for the flood risk assessment is based on 'The Planning System and Flood Risk Management Guidelines for Planning Authorities' (2009)' and also incorporating the Strategic Flood Risk Assessment. The FRM Guidelines require the planning system at national, regional, and local levels to:

- Avoid development in areas at risk of flooding, particularly floodplains, unless there are proven wider sustainability grounds that justify appropriate development.
- Adopt a sequential approach if applicable to flood risk management when assessing the location for new development based on avoid, substitute, justify, mitigate, and proceed; and
- Incorporate flood risk assessment into the process of making decisions on planning applications and planning appeals.

1.3 Stages of the Flood Risk Assessment

The detail and complexity of the study required should be appropriate to the scale and potential impact of the development. For the purposes of this study, the following have been considered:

- Available information on historical flooding in the area.
- Site level information.
- Details of structures, which may influence hydraulics of the watercourse and consideration of the effect of blockage of structures.
- Estimates of design levels when works have been completed.

Structure of the Flood Risk Assessment

The Planning System and Flood Risk Management-Guidelines for Planning Authorities (Department of the Environment & Local Government November 2009) recommend that a staged approach is adopted when undertaking a Flood Risk Assessment (FRA). The recommended stages are briefly described below: -

• Stage 1 – Flood Risk Identification

To identify whether there may be any flooding or surface water management issues that will require further investigation. This stage mainly comprises a comprehensive desk study of available information to establish whether a flood risk issue exists or whether one may exist in the future.

• Stage 2 - Initial Flood Risk Assessment

If a flood risk issue is deemed to exist arising from the Stage 1 Flood Risk Identification process, the assessment proceeds to Stage 2, which confirms the sources of flooding, appraises the adequacy of existing information, and determines the extent of additional surveys and the degree of modelling that will be required. Stage 2 must be sufficiently detailed to allow the application of the sequential approach within the flood risk zone.

• Stage 3 - Detailed Flood Risk Assessment

A detailed FRA is carried out where necessary to assess flood risk issues in sufficient detail and to provide a quantitative appraisal of potential flood risk.

1.4 Development Plans and Policy Context

The Leitrim County Development Plan 2023 - 2029 currently in place (Strategic Flood Risk Assessment) has been considered in this SFRA.

2.0 SITE DESCRIPTION & LOCATION

2.1 Site Description

The application site is located in Keshcarrigan, Co. Leitrim. Access to the site will be via the existing road. The site is bounded to the southwest by an existing road, to the northwest by a residential house, to the northeast by a hedge and the southeast by existing carparking area.

The predominant land-use surrounding the site consists of the urban fabric of Keshcarrigan town whilst agriculture is the dominant land-use on lands on the outskirts of Keshcarrigan.

Figure 1 - Site Location



2.2 Development Proposal

The proposed new development will have a finished floor level of 67.800mOD.

Figure 2 - Site Layout Plan and levels

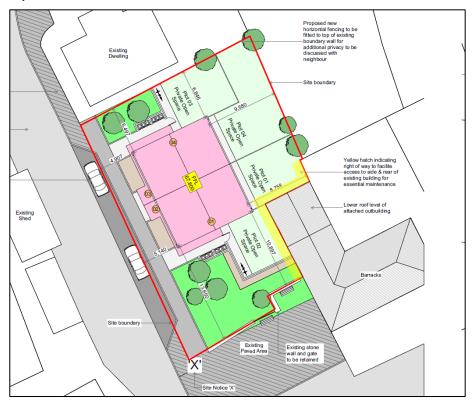
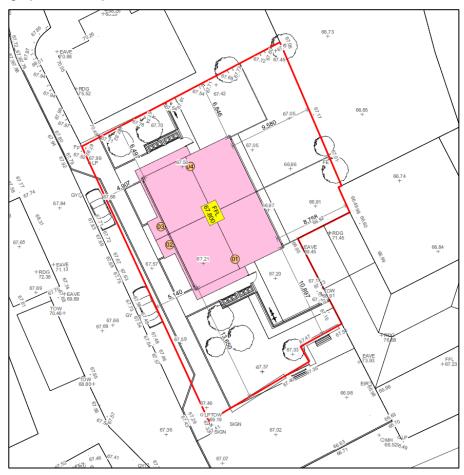


Figure 3 – Topographical Survey



2.3 Site Levels and Topography Survey

A topographical site survey which is incorporated into the site layout plan. All elevations quoted being relative to Malin Head Datum. The proposed finished floor levels of the new development will be 67.80mOD. No area of the proposed site is prone to pluvial and fluvial flooding according to the OPW National Flood Hazard Map, National Flood Hazard Map, GSI Subsoil Mapping, Historical OSI Map, Groundwater Flood Mapping National Indicative, Fluvial – Mid Range Future Scenario and National Indicative Fluvial – High Range Future Scenario. Elevations of the site are outlined in Table no. 1 below.

Table 1.0 Site Elevations

Location	Proposed Elevation (mOD)
Proposed Development finished floor levels	67.80
Elevation at the development entrance	67.59 – 67.88
Elevation at the northeast boundary	67.69 – 67.53
Elevation at the northwest boundary	67.41 – 67.53
Elevation at the southwest boundary	67.41 – 67.92
Elevation at the southeast boundary	67.06 – 67.92
Level of access road into the site	66.84 - 67.84

Wynne Gormley Gilsenan Architects & Surveyors presented a site layout map which shows the proposed new development to be located on the site see Figure 2 & 3 above. The site is accessed via the southwestern boundary of the site. The lowest part of the site is towards the southeastern corner. A copy of the topographical survey drawing is included in appendix A

3.0 GEOLOGY & HYDROGEOLOGY

The hydrogeology of the site was assessed by means of a desk study of relevant literature. This included available geological and hydrogeological information and maps from the Geological Survey of Ireland (GSI) and the EPA. Groundwater can be defined as water that is stored in, or moves through, pores and cracks in subsoils.

3.1 Soils

The alluvial deposit maps of the Geological Survey of Ireland (GSI) were consulted to assess the extent of any alluvial deposits in the vicinity of the development site. Alluvial deposits can be an indicator of areas that have been subject to flooding in the recent geological past.

Figure 4 below illustrates the sub-soils mapping for the general area of the site.



Figure 4 - GSI Subsoil Mapping

Figure 4 above indicates that the development site is entirely underlain by till derived from limestone. There are no alluvial deposits mapped within the boundary of the site.

3.2 Hydrology

The potential of rock to store and transport water is governed by permeability of which there are two types, intergranular and fissure permeability. The GSI, EPA and the Department of Environment, Heritage, and Local Government (DOEHLG) have developed a Programme of Groundwater Protection Schemes (GPWS), with the aim of maintaining the quality and quantity of groundwater in Ireland, and in some cases improving

groundwater quality, by applying a risk assessment approach to groundwater protection and sustainable development.

From the GSI maps for the area it can be seen that the bedrock aquifer underlying the site is located within an area of extreme groundwater vulnerability.

Figure 5 Groundwater/Aquifer Map

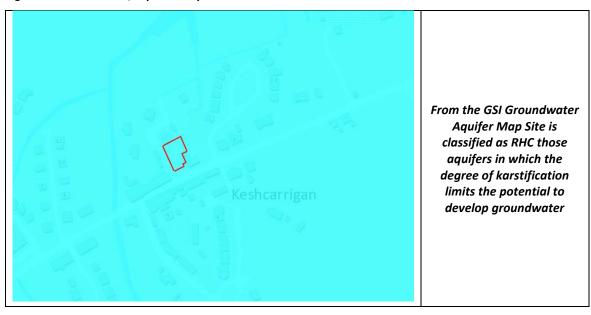
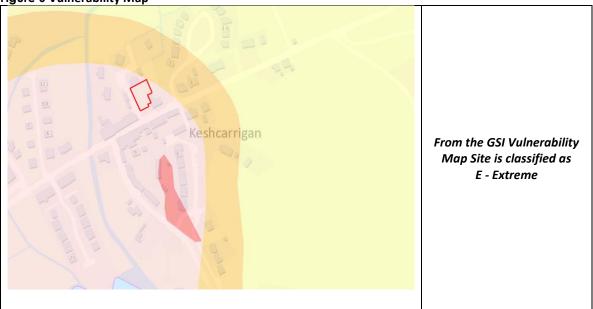


Figure 6 Vulnerability Map



3.3 Affected Water bodies

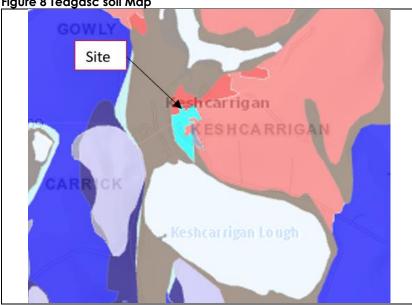
The application site is located within the Erne (36), Catchment (36), Sub-Catchment (Yellow[Ballinamore]_SC_010) and Sub-Basin (Adhacashlaun_030). During the survey carried out by Traynor Environmental Ltd no drains or streams within or adjacent to the application site. The Prughlish Stream is 65m west of the application site. This stream flows towards the Lough Scur, which is approx. 190m north of the application site. There is no connectivity between the site and the Prughlish Stream, Lough Scur or any other watercourse.

Figure 7 Bedrock Map



From the GSI Bedrock Map Site is classified as Dinantian Pure Bedded Limestones

Figure 8 Teagasc soil Map



From the Teagasc Subsoil Map Site is classified as Till derived chiefly from Namurian rocks and Urban

Figure 9 Ground Waterbodies Risk



From the EPA Map Site Shows the Ground Waterbodies Risk as Not at risk

4.0 FLOODING HISTORY

As part of the study data collection phase, a number of available sources of information generally as set out in the *Planning and Flood Risk Management – Guidance for Planning Authorities* were investigated in order to build an understanding of the potential risk of flooding to the site. The following review highlights the key findings of the anecdotal evidence collection exercise.

4.1 Published Information

4.1.1 OPW National Preliminary Flood Risk Assessment

The OPW is the lead agency for flood risk management in Ireland and is the national competent authority for the EU Floods Directive. OPW works in close partnership with all Local Authorities in delivering the objectives of the CFRAM Programme.

4.1.2 OPW National Flood Hazard Mapping

The OPW's online National Flood Hazard Mapping Database provides information on reported floods, in the form of reports, photographs and newspaper articles. The database provides information on historic flooding events. No flooding events are recorded within the site area.

4.2 Historical OSI Maps

The historical 6" OSI maps, dated c.1830-1840, and slightly more detailed 25" OSI maps, dated later c.1900-1910, show no structures on the proposed site. The land would have been typically used for agricultural grazing. There are no indicators of flooding on historical maps.

Historic 6 Inch Mapping

Historic 25 Inch Mapping

2-434

1-565

1-436

1-436

1-436

1-436

1-436

1-436

1-436

1-436

1-436

1-436

1-436

1-436

1-436

1-436

1-436

1-436

1-436

1-436

1-436

1-436

1-436

1-436

1-436

1-436

1-436

1-436

1-436

1-436

1-436

1-436

1-436

1-436

1-436

1-436

1-436

1-436

1-436

1-436

1-436

1-436

1-436

1-436

1-436

1-436

1-436

1-436

1-436

1-436

1-436

1-436

1-436

1-436

1-436

1-436

1-436

1-436

1-436

1-436

1-436

1-436

1-436

1-436

1-436

1-436

1-436

1-436

1-436

1-436

1-436

1-436

1-436

1-436

1-436

1-436

1-436

1-436

1-436

1-436

1-436

1-436

1-436

1-436

1-436

1-436

1-436

1-436

1-436

1-436

1-436

1-436

1-436

1-436

1-436

1-436

1-436

1-436

1-436

1-436

1-436

1-436

1-436

1-436

1-436

1-436

1-436

1-436

1-436

1-436

1-436

1-436

1-436

1-436

1-436

1-436

1-436

1-436

1-436

1-436

1-436

1-436

1-436

1-436

1-436

1-436

1-436

1-436

1-436

1-436

1-436

1-436

1-436

1-436

1-436

1-436

1-436

1-436

1-436

1-436

1-436

1-436

1-436

1-436

1-436

1-436

1-436

1-436

1-436

1-436

1-436

1-436

1-436

1-436

1-436

1-436

1-436

1-436

1-436

1-436

1-436

1-436

1-436

1-436

1-436

1-436

1-436

1-436

1-436

1-436

1-436

1-436

1-436

1-436

1-436

1-436

1-436

1-436

1-436

1-436

1-436

1-436

1-436

1-436

1-436

1-436

1-436

1-436

1-436

1-436

1-436

1-436

1-436

1-436

1-436

1-436

1-436

1-436

1-436

1-436

1-436

1-436

1-436

1-436

1-436

1-436

1-436

1-436

1-436

1-436

1-436

1-436

1-436

1-436

1-436

1-436

1-436

1-436

1-436

1-436

1-436

1-436

1-436

1-436

1-436

1-436

1-436

1-436

1-436

1-436

1-436

1-436

1-436

1-436

1-436

1-436

1-436

1-436

1-436

1-436

1-436

1-436

1-436

1-436

1-436

1-436

1-436

1-436

1-436

1-436

1-436

1-436

1-436

1-436

1-436

1-436

1-436

1-436

1-436

1-436

1-436

1-436

1-436

1-436

1-436

1-436

1-436

1-436

1-436

1-436

1-436

1-436

1-436

1-436

1-436

1-436

1-436

1-436

1-436

1-436

1-436

1-436

1-436

1-436

1-436

Figure 10 Historical OSI Maps

4.3 OPW National Flood Hazard Mapping

The historic flood event data map for keshcarrigan, Co. Leitrim area obtained from the OPW flood mapping website is shown in Figure 11. The map provides no evidence of any actual historical flood events occurring at the site.

Map Legend

⚠ Single Flood Event

⚠ Recurring Flood Event

☐ Past Flood Event Extents
☐ Drainage Districts Benefited Lands*
☐ Land Commission Benefited Lands*
☐ Arterial Drainage Schemes Benefited Lands*

* Important: These maps do not indicate flood hazard or flood extent. Their purpose and scope is explained on Floodinfo.ie

Figure 11 - OPW National Flood Hazard Map

In Summary the OPW Flood Mapping indicates that:

- The site is not classified as Benefiting Lands.
- OPW flood maps indicate that no flooding events occurred on the proposed site.

4.4 Groundwater Flood Mapping

Historic and Predictive Groundwater Mapping for Ireland was prepared by the GSI Department of Communication, Climate Action, and Environment in collaboration with Trinity College Dublin and the Institute of Technology Carlow.

Figure 12 below illustrates an extract from the above groundwater flood mapping in the vicinity of the development site.

The GSI Groundwater Mapping indicates no areas of predictive or historical groundwater or surface water flooding located in the vicinity of the development site.

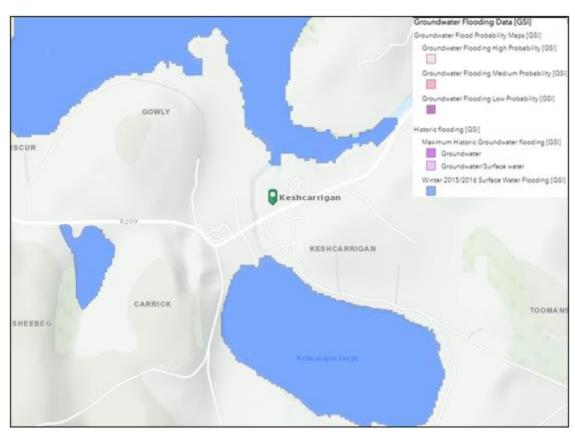


Figure 12 - Groundwater Flood Map (Site marked)

4.5 CFRAM Fluvial Flood Risk Map

This area of County Leitrim has not been included as an Area of Further Assessment as part of the CFRAM Study.

4.6 National Indicative Fluvial – Mid Range Future Scenario

The below National Indicative Fluvial – Mid Range Future Scenario map indicates no areas of predictive flooding located in the vicinity of the development site.

GOWLY

Keshcarrigan

KESHCARRIGAN

Keshcarrigan Lough

Figure 13 - National Indicative Fluvial – Mid Range Future Scenario (Site marked X)

Figure 13 identifies that:

• No area of the site is at risk of flooding

4.7 National Indicative Fluvial – High Range Future Scenario

The below National Indicative Fluvial – High Range Future Scenario map indicates no areas of predictive flooding located in the vicinity of the development site.



Figure 14 - National Indicative Fluvial – High Range Future Scenario (Site marked X)

Figure 14 identifies that:

• No area of the site is at risk of flooding.

5.0 Assessment of Flooding Mechanisms

5.1 Preamble

The Irish government, as part of its development control procedures, advises against inappropriate development in areas at risk of flooding and the avoidance of new developments increasing flood risk elsewhere in accordance with their Planning Policy Document. The following assessment determines the flood hazards to the life and property at the site in order to subsequently assess the site and proposed development relative to the Flood Risk Framework contained within the Planning Policy Document.

5.2 Initial Assessment

The following is a record of the screening assessment of the development site for potential flooding mechanisms requiring subsequent detailed assessment, based on the information obtained from the background information review and consultations.

Table 2.0 Possible Flooding Mechanisms

Source/Pathway	Significant	Comment/Reason
Fluvial Flooding		
Flood Plain	No	The site is not located on a floodplain.
Structure Blockage	No	No hydraulic features where noted.
Flood Defence Failure	N/A	There are no flood defences located in the vicinity of the site.
Coastal Flooding		
Tidal/Coastal	N/A	Site is not at affected by tidal/coastal flooding.
Other		
Urban drainage	No	Urban drainage will not be affected.
Fluvial Flooding	N/A	None of the site is affected by Fluvial Flooding.
Groundwater	N/A	Ground water flooding not deemed to be an issue.
Pluvial Flooding	No	None of the site is affected by Pluvial Flooding.
Infrastructure failure	No	Infrastructure failure not expected to be an issue on the site.
Rainfall Ponding	No	Rain fall ponding is not expected to be an issue on the site.
Reservoirs /Canals/	N/A	There are no impoundments or reservoirs in close proximity, or which drain to
Artificial Sources	14//1	the site.

5.3 Flood Mechanisms

Flooding is a natural process and can happen at any time in a wide variety of locations. Flooding can come from rivers and the sea, directly from rainfall on the ground surface and from rising groundwater, surcharging sewers, and drainage systems.

5.3.1 Fluvial Flooding

Fluvial Flooding occurs when rivers and streams break their banks and water flows out onto the adjacent low-lying areas (the natural floodplains). This can arise where the runoff from heavy rain exceeds the natural capacity of the river channel and can be exacerbated where a channel is blocked or constrained or, in estuarine areas, where high tide levels impede the flow of the river out into the sea.

Different rivers will respond differently to rainfall events, depending on a range of factors such as the size and slope of the catchment, the permeability of the soil and underlying rock, the degree of urbanization of the catchment and the degree to which flood waters can be stored and slowly released into lakes and along the river's floodplains. A storm of a given rainfall depth and duration may cause flooding in one river, but not in another, and some catchments may be more prone than others to prolonged rainfall or a series of rain events. River flooding can occur rapidly in short, steep rivers or after some time, and some distance from where the rain fell, in larger or more gently flowing rivers. Changes in rainfall patterns, such as might be caused by climate change, will have different impacts on flood magnitudes and frequency in different catchments. There are no surface water channels located along the site boundaries. The National Flood Hazard Map also showed no indication of previous fluvial flood events at the site. Fluvial flood risk is therefore not deemed to be a potential source of flooding. GSI Subsoil Mapping, Historical OSI Map, Fluvial – Mid Range Future Scenario and National Indicative Fluvial – High Range Future Scenario did not identify the site as being at risk of fluvial flooding.

5.3.2 Pluvial flooding:

This type of flooding is defined as flooding from rainfall-generated overland flow before the runoff enters any watercourse or sewer. This mainly occurs when intense rainfall, often of short duration, that is unable to soak into the ground or enter drainage systems, can run quickly off land and result in local flooding. It can also result when the drainage system is overwhelmed by heavy rainfall, becomes blocked or is of inadequate capacity. Flood risk from pluvial flooding exists in all areas. Provision of adequate storm water drainage systems will minimise the risk of pluvial flooding sources.

There is no area inside the site boundary being at risk of pluvial flooding according to the GSI Subsoil Mapping, Historical OSI Map, Groundwater Flood Mapping and National Flood Hazard Map. There is no evidence of seasonal flooding within the site boundary. Figures 2 & 3 includes the topographical map for the site. The topographical map show that any accumulation of surface water is likely to drain naturally towards the southeastern corner.

5.3.3 Groundwater flooding:

Groundwater flooding occurs when water levels in the ground rise above surface elevation following prolonged and heavy rainfall. It is most likely to occur in low-lying areas underlain by permeable rocks. Groundwater flooding may take weeks or months to dissipate because groundwater flow is much slower than surface flow and water levels thus take much longer to fall.

There is no history of groundwater flooding at the site. Groundwater flow direction appears to be from northwest to southeast and the hydraulic gradient is relatively shallow.

5.4 Benefiting Lands

None of the site or the access road is classified as being in benefitting lands. Benefitting land maps were prepared to identify areas that would benefit from land drainage schemes and typically indicate low-lying land near rivers and streams that might be prone to flooding. The emphasis of these schemes was the improvement of agricultural land.

5.5 Flood Risk Zones

The Planning System and Flood Risk Management Guidelines (hereinafter referred to as the PSAFRM Guidelines) adopt a sequential approach to managing flood risk by reducing exposure to flooding through land-use planning. The approach adopted by the PSAFRM Guidelines establishes three zones (PSAFRM Guidelines paragraph 2.23) on a sliding scale of flood risk – see Table 3.0.

Table 3.0: Flood Risk Zones

Zone A	High Probability of Flooding	
	Where the annual probability of flooding is:	
	greater than 1% AEP for fluvial flooding or	
	greater than 0.5% AEP for coastal flooding	
Zone B	Moderate Probability of Flooding	
	Where the annual probability of flooding is:	
	between 0.1% AEP and 1% AEP for fluvial flooding or	
	between 0.1% AEP and 0.5% AEP for coastal flooding	
Zone C	Low Probability of Flooding	
	Where the annual probability of flooding is:	
	less than 0.1% AEP for fluvial flooding and	
	less than 0.1% AEP for coastal flooding	

The PSAFRM Guidelines classify potential development in terms of its vulnerability to flooding. The types of development falling within each vulnerability class are described in Table 3.1 of the PSAFRM Guidelines.

The 'Planning System and Flood Risk Management Guidelines' list the planning implications for each flood zone, as summarised below.

5.5.1 Zone A – High Probability of Flooding

Most types of development would not be considered in this zone. Development in this zone should only be considered in exceptional circumstances, such as in city and town centres, or in the case of essential infrastructure that cannot be located elsewhere, and where the 'Planning System and Flood Risk Management Guidelines' justification test has been applied. Only water-compatible development, such as docks and marinas, dockside activities that require a waterside location, amenity open space and outdoor sports and reaction would be considered appropriate in this zone.

5.5.2 Zone B – Moderate Probability of Flooding.

Highly vulnerable development such as hospitals, residential care homes, Garda, fire and ambulance stations, dwelling houses, strategic transport, and essential utilities infrastructure would generally be considered inappropriate in this zone, unless the requirements of the justification test can be met. Less vulnerable development such as retail, commercial and industrial uses and recreational facilities might be considered appropriate in this zone. In general, however, less vulnerable development should only be considered in this zone if adequate lands or sites are not available in Zone C and subject to a flood risk assessment to the appropriate level of detail to demonstrate that flood risk to the development can be adequately managed and that development in this zone will not adversely affect adjacent lands and properties.

5.5.3 Zone C – Low to Negligible Probability of Flooding

Development in this zone is appropriate from a flood risk perspective. Developments in this zone are generally not considered at risk of fluvial flooding and would not adversely affect adjacent lands and properties from a flood risk perspective.

5.6 Zone Area of the Site

In the context of the 'Planning System and Flood Risk Management Guidelines, DOEHLG, 2009' the output and findings of this Site-Specific Flood Risk Assessment indicate that the site falls within Flood Zone C. In accordance with the 'Planning System & Flood Risk Management Guidelines, DOEGLG, 2009' the development is therefore not subject to the requirements of The Justification Test.

6.0 S-P-R Model

The flood risk assessment is carried out using the source-pathway-receptor (S-P-R) model, as outlined below. The S-P-R model is used to identify the sources of flood water, the people and assets affected by potential flooding, and the pathways by which the flood water reaches those receptors. Consideration will be given to the predominant sources, pathways, and receptors in terms of the influence they have on site flooding, or the manner in which they may be impacted. The primary water sources on site are as follows:

Figure 15: Source – Pathway – Receptor Model



7.0 DESIGN FLOOD LEVELS

The Flood Risk Guidelines (2008) require a freeboard of 300 mm above extreme flood level, plus a climate change factor. There is no extreme flood level for the proposed site.

The Proposed finished floor levels for the development are 67.80mOD, and the level of the existing access road ranges from 66.84 - 67.84mOD

8.0 SUMMARY OF FINDINGS AND RECOMMENDATIONS

8.1 Flood Risk to Proposed Developments

The proposed development will not cause flooding to any other proposed developments in the area due to the finished floor level of the new buildings.

8.2 Flood Risk to Adjacent Developments

The development will not cause any direct increased flood risk to adjacent properties or land holdings as the ground level is not being raised.

8.3 Design Considerations/Mitigation Measures

8.3.1 Flood Storage Compensation

No additional flood storage compensation is deemed necessary.

8.3.2 Drainage Design

Surface water drainage design is to be as per the requirements of Leitrim County Council Water Services Department and any additional Code of practice they may require.

8.3.3 Maintenance

The developer is to ensure that maintenance of the site drainage which will include management of vegetation, cleaning of obstructions etc. is provided for as part of the overall management plan for the site.

8.4 Access and Egress

The primary exit route is on the west boundary of the site which connects to the existing road network.

9.0 CONCLUSION

Based on the flood risk assessment, we conclude that the proposed development:

- Will not be at risk of flooding.
- There will be no need for any additional fill on the site.
- Will not obstruct or impede important flow paths.
- Will not result in residual risks to the area and/or development that cannot be managed to an acceptable level.
- The access road is not at risk of flooding.

Signed:

Nevin Traynor

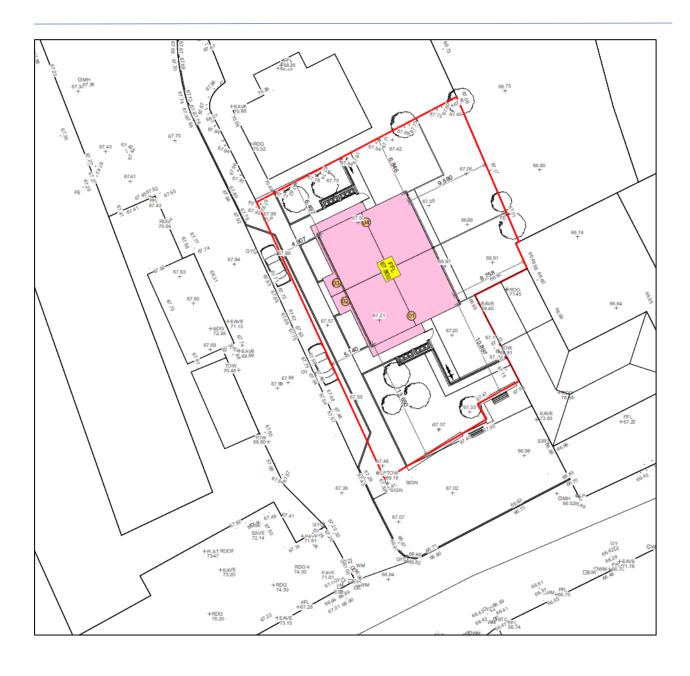
BSc. Env, H. Dip I.T, Cert SHWW. For Traynor Environmental Ltd

Now Tramor

FLOOD RISK ASSESSMENT COMPLETED BY TRAYNOR ENVIRONMENTAL LTD

APPENDIX A – TOPOGRAPHICAL SURVEY





FLOOD RISK ASSESSMENT

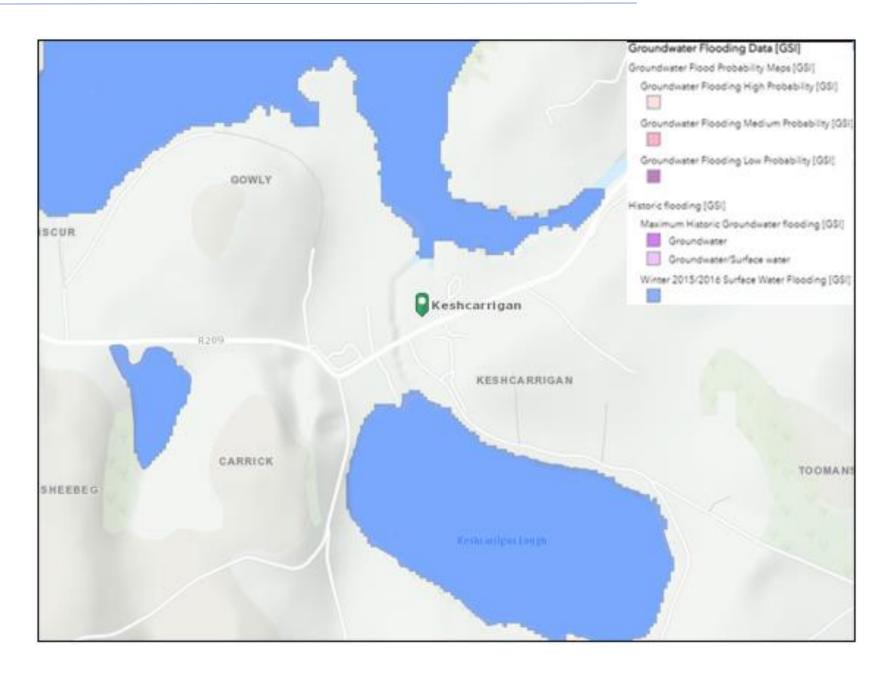
COMPLETED BY

TRAYNOR ENVIRONMENTAL LTD

APPENDIX B - GROUNDWATER FLOOD MAP







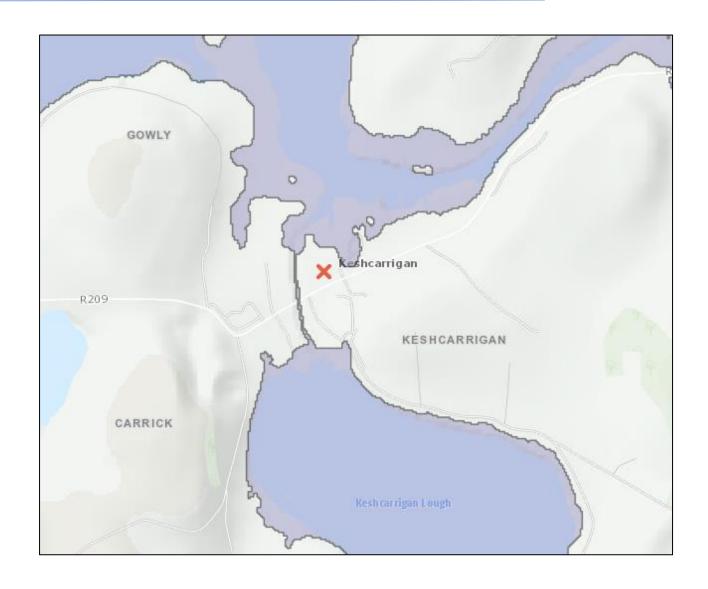


FLOOD RISK ASSESSMENT COMPLETED BY TRAYNOR ENVIRONMENTAL LTD

APPENDIX C- NATIONAL INDICATIVE FLUVIAL - MID RANGE FUTURE SCENARIO









FLOOD RISK ASSESSMENT

COMPLETED BY

TRAYNOR ENVIRONMENTAL LTD

APPENDIX D- NATIONAL INDICATIVE FLUVIAL - HIGH RANGE FUTURE SCENARIO





