## Whitehill Environmental



Noreen McLoughlin, MSc

**Environmental Consultant** 

Whitehill
Edgeworthstown
Co. Longford
& (087) 4127248 / (043) 6672775

☐ noreen.mcloughlin@gmail.com

# HABITATS DIRECTIVE SCREENING OF A PROPOSED DEVELOPMENT IN KILBODERRY, CARRICK-ON-SHANNON, CO LEITRIM



Leitrim County Council c/o WGG Architects 21 Church View Cavan

October 2022

# TABLE OF CONTENTS

1	Introduction	3
1.1 1.2	Background Regulatory Context	3
2	METHODOLOGY	7
2.1 2.2 2.3 2.4 2.5	Appropriate Assessment Statement of Competency Field Studies Desk Studies & Consultation Assessment Methodology	9 9
3	Screening	11
3.1 3.2 3.3 3.4 3.5	Development Description Site Location and Surrounding Environment Natura 2000 Sites Identified Impact Assessment Finding of No Significant Effects	13 18 20
4	APPROPRIATE ASSESSMENT CONCLUSION	24

## 1 Introduction

#### 1.1 BACKGROUND

Article 6 of the EU Habitat's Directive (Council Directive 92/43/EEC) requires that all plans and projects be screened for potential impacts on Special Areas of Conservation (SACs) or Special Protection Areas (SPAs). The aim of this screening process is to establish whether or not a full Appropriate Assessment of the proposed plan or project is necessary.

A comprehensive assessment of the potential impacts of a proposed development in Kilboderry, Carrick-on-Shannon, Co. Leitrim on designated European sites was carried out in October 2022 by Noreen McLoughlin, MSc, MCIEEM of Whitehill Environmental. This assessment allowed areas of potential ecological value and potential ecological constraints associated with the proposed development to be identified and it also enabled potential ecological impacts associated with the proposed development to be assessed and mitigated for.

The location of the proposed development is within 15km of sites designated under European Law. As such and in accordance with Article 6(3) of the EU Habitat's Directive (Council Directive 92/43/EEC) regarding Appropriate Assessment, this screening exercise for Appropriate Assessment was carried out in order to identify whether any significant impacts on designated sites are likely. This exercise will also determine the appropriateness of the proposed project, in the context of the conservation status of the designated sites.

#### 1.2 REGULATORY CONTEXT

#### **RELEVANT LEGISLATION**

The Birds Directive (Council Directive2009/147/EC) recognises that certain species of birds should be subject to special conservation measures concerning their habitats. The Directive requires that Member States take measures to classify the most suitable areas as Special Protection Areas (SPAs) for the conversation of bird species listed in Annex 1 of the Directive. SPAs are selected for bird species (listed in Annex I of the Birds Directive), that are regularly occurring populations of migratory bird species and the SPA areas are of international importance for these migratory birds.

The EU Habitats Directive (92/43/EEC) requires that Member States designate and ensure that particular protection is given to sites (Special Areas of Conservation) which are made up of or support particular habitats and species listed in annexes to this Directive.

Articles 6(3) and 6(4) of this Directive also call for the undertaking of an Appropriate Assessment for plans and projects not directly connected with or necessary to the management of, but which are likely to have a significant effect on any European designated sites (i.e. SACs and SPAs).

The Water Framework Directive (WFD) (2000/60/EC), which came into force in December 2000, establishes a framework for community action in the field of water policy. The WFD was transposed into Irish law by the European Communities (Water Policy) Regulations 2003 (S.I. 722 of 2003). The WFD rationalises and updates existing legislation and provides for water management on the basis of River Basin Districts (RBDs). RBDs are essentially administrative areas for coordinated water management and are comprised of multiple river basins (or catchments), with cross-border basins (i.e. those covering the territory of more than one Member State) assigned to an international RBD. The aim of the WFD is to ensure that waters achieve at least good status by 2027 and that status does not deteriorate in any waters.

## Appropriate Assessment and the Habitats Directive

Directive 92/43/EEC on the Conservation of Natural Habitats and Wild Fauna and Flora – the 'Habitats Directive' - provides legal protection for habitats and species of European importance. Article 2 of the Directive requires the maintenance or restoration of habitats and species of European Community interest, at a favourable conservation status. Articles 3 - 9 provide the legislative means to protect habitats and species of Community interest through the establishment and conservation of an EU-wide network of sites known as *Natura 2000*. Natura 2000 sites are Special Areas of Conservation (SACs) designated under the Habitats Directive and Special Protection Areas (SPAs) designated under the Conservation of Wild Birds Directive (79/409/EEC).

Articles 6(3) and 6(4) of the Habitats Directive sets out the decision-making tests for plans or projects affecting Natura 2000 sites. Article 6(3) establishes the requirement for Appropriate Assessment:

"Any plan or project not directly connected with or necessary to the management of the site but likely to have a significant effect thereon, either individually or in combination with other plans or projects, shall be subject to appropriate assessment of its implications for the site in view of the site's conservation objectives. In the light of the conclusions of the assessment of the implications for the site and subject to the provisions of paragraph 4, the competent national authorities shall agree to the plan or project only after having

ascertained that it will not adversely affect the integrity of the site concerned and, if appropriate, after having obtained the opinion of the general public."

Article 6(4) deals with the steps that should be taken when it is determined, as a result of appropriate assessment, that a plan/project will adversely affect a European site. Issues dealing with alternative solutions, imperative reasons of overriding public interest and compensatory measures need to be addressed in this case.

#### Article 6(4) states:

"If, in spite of a negative assessment of the implications for the site and in the absence of alternative solutions, a plan or project must nevertheless be carried out for imperative reasons of overriding public interest, including those of a social or economic nature, the Member States shall take all compensatory measures necessary to ensure that the overall coherence of Natura 2000 is protected. It shall inform the Commission of the compensatory measures adopted.

Where the site concerned hosts a priority natural habitat type and/or a priority species, the only considerations which may be raised are those relating to human health or public safety, to beneficial consequences of primary importance for the environment or, further to an opinion from the Commission, to other imperative reasons of overriding public interest."

## The Appropriate Assessment Process

The aim of Appropriate Assessment is to assess the implications of a proposal in respect of a designated site's conservation objectives.

The 'Appropriate Assessment' itself is an assessment which must be carried out by the competent authority which confirms whether the plan or project in combination with other plans and projects will have an adverse impact on the integrity of a European site.

Screening for Appropriate Assessment shall be carried out by the competent authority as set out in Section 177U(1) and (2) of the Planning and Development Act 2000 (as amended) as follows:

'(1) A screening for appropriate assessment of a draft Land use plan or application for consent for proposed development shall be carried out by the competent authority to assess, in view of best scientific knowledge, if that Land use plan or proposed development, individually or in combination with another plan or project is likely to have a significant effect on the European site.

- (2) A competent authority shall carry out a screening for appropriate assessment under subsection (1) before—
- (a) a Land use plan is made including, where appropriate, before a decision on appeal in relation to a draft strategic development zone is made, or
- (b) consent for a proposed development is given.'

The competent authority shall determine that an Appropriate Assessment is not required if it can be excluded, that the proposed development, individually or in combination with other plans or project will have a significant effect on a European site.

Where the competent authority cannot exclude the potential for a significant effect on a European site, an Appropriate Assessment shall be deemed required.

Where an Appropriate Assessment is required, the conclusions of the Appropriate Assessment Report (Natura Impact Statement (NIS)) should enable the competent authority to ascertain whether the plan or proposed development would adversely affect the integrity of the European site. If adverse impacts on the integrity of a European site cannot be avoided, then mitigation measures should be applied during the appropriate assessment process to the point where no adverse impacts on the site remain. Under the terms of the Habitats Directive consent can only be granted for a project if, as a result of the appropriate assessment either (a) it is concluded that the integrity of any European sites will not be adversely affected, or (b) after mitigation, where adverse impacts cannot be excluded, there is shown to be an absence of alternative solutions, and there exists imperative reasons of overriding public interest for the project should go ahead.

Section 177(V) of the Planning and Development Act 2000 (as amended) outlines that the competent authority shall carry out the Appropriate Assessment, taking into account the Natura Impact Statement (amongst any other additional or supplemental information). A determination shall then be made by the competent authority in line with the requirements of Article 6(3) of the Habitats Directive as to whether the plan or proposed development would adversely affect the integrity of a European site, prior to consent being given.

## 2 METHODOLOGY

## 2.1 APPROPRIATE ASSESSMENT

This Statement of Screening for Appropriate Assessment (Stage 1) has been prepared with reference to the following:

- European Commission (2018). Managing Natura 2000 Sites: The Provisions of Article 6 of the 'Habitats' Directive 92/43/EEC.
- European Commission (2021). Assessment of Plans and Projects Significantly Affecting Natura 2000 sites: Methodological Guidance on the Provisions of Article 6(3) and (4) of the Habitats Directive 92/43/EEC.
- European Commission (2006). Nature and Biodiversity Cases: Ruling of the European Court of Justice.
- European Commission (2007). Clarification of the Concepts of: Alternative Solution, Imperative Reasons of Overriding Public Interest, Compensatory Measures, Overall Coherence, Opinion of the Commission.
- Department of Environment, Heritage and Local Government (2009).
   Appropriate Assessment of Plans and Projects in Ireland: Guidance for Planning Authorities.

The EC Guidance sets out a number of principles as to how to approach decision making during the process. The primary one is 'the precautionary principle' which requires that the conservation objectives of Natura 2000 should prevail where there is uncertainty.

When considering the precautionary principle, the emphasis for assessment should be on objectively demonstrating with supporting evidence that:

- There will be no significant effects on a Natura 2000 site;
- There will be no adverse effects on the integrity of a Natura 2000 site;
- There is an absence of alternatives to the project or plan that is likely to have an adverse effect to the integrity of a Natura 2000 site; and
- There are compensation measures that maintain or enhance the overall coherence of Natura 2000.

This translates into a four stage process to assess the impacts, on a designated site or species, of a policy or proposal.

The EC Guidance states that "each stage determines whether a further stage in the process is required". Consequently, the Council may not need to proceed through all four stages in undertaking the Appropriate Assessment.

The four-stage process is:

**Stage 1: Screening** – The process which identifies the likely impacts upon a Natura 2000 site of a project or plan, either alone or in combination with other projects or plans, and considers whether or not these impacts are likely to be significant;

Stage 2: Appropriate Assessment – The consideration of the impact on the integrity of the Natura 2000 site of the project or plan, either alone or in combination with other projects or plans, with respect to the site's structure and function and its conservation objectives. Additionally, where there are adverse impacts, an assessment of the potential mitigation of those impacts;

**Stage 3: Assessment of Alternative Solutions** – The process which examines alternative ways of achieving objectives of the project or plan that avoid adverse impacts on the integrity of the Natura 2000 site;

Stage 4: Assessment where no alternative solutions exist and where adverse impacts remain – An assessment of the compensatory measures where, in the light of an assessment of imperative reasons of overriding public interest (IROPI), it is deemed that the project or plan should proceed.

In complying with the obligations set out in Articles 6(3) and following the guidelines described above, this screening statement has been structured as a stage by stage approach as follows:

- Description of the proposed project;
- Identification of the Natura 2000 sites close to the proposed development;
- Identification and description of any individual and cumulative impacts on the Natura 2000 sites likely to result from the project;
- Assessment of the significance of the impacts identified above on site integrity.
   Exclusion of sites where it can be objectively concluded that there will be no significant effects;
- Description of proven mitigation measures.

## 2.2 STATEMENT OF COMPETENCY

This AA Screening report was carried out by Noreen McLoughlin, BA, MSc, MCIEEM. Noreen has an honours degree in Zoology and an MSc in Freshwater Ecology from Trinity College, Dublin and she has been a full member of the Chartered Institute of Ecology and Environmental Management for over sixteen years. Noreen has over 17 years' experience as a professional ecologist in Ireland.

#### 2.3 FIELD STUDIES

A visit to the site of the proposed application in Kilboderry was conducted on October 13<sup>th</sup>2022, when field notes, species lists and photographs were taken. Habitats within the application site were classified in accordance to Level 3 of *A Guide to Habitats in Ireland* (Fossit, 2000). Particular attention was paid to invasive plant species within the application site.

## 2.4 DESK STUDIES & CONSULTATION

Information on the site and the area of the proposed development was studied prior to the completion of this statement. The following data sources were accessed in order to complete a thorough examination of potential impacts:

- National Parks and Wildlife Service Aerial photographs and maps of designated sites, information on habitats and species within these sites and information on protected plant or animal species, conservation objectives, site synopses and standard data forms for relevant designated sites.
- Environmental Protection Agency (EPA)- Information pertaining to water quality, geology and licensed facilities within the area;
- Myplan.ie Mapped based information;
- National Biodiversity Data Centre (NBDC) Information pertaining to protected plant and animal species within the study area;
- Bing maps & Google Street View High quality aerials and street images;
- WGG Architects Plans and Information Pertaining to the Development
- Leitrim County Council Information on planning history in the area for the assessment of cumulative impacts.

## 2.5 ASSESSMENT METHODOLOGY

The proposed development was assessed to identify its potential ecological impacts and from this, the Zone of Influence (ZoI) of the proposed development was defined. Based on the potential impacts and their ZoI, the Natura 2000 sites potentially at risk from direct, indirect or in-combination impacts were identified. The assessment considered all potential impact sources and pathways connecting the proposed development to Natura 2000 sites, in view of the conservation objectives supporting the favourable conservation condition of the site's Qualifying Interests (QIs) or Special Conservation Interests (SCIs).

The conservation objectives relating to each Natura 2000 site and its QIs/SCIs are cited generally for SACs as "to maintain or restore the favourable conservation condition of the Annex I habitat(s) and/or Annex II species for which the SAC has been selected", and for SPAs "to maintain or restore the favourable conservation condition of the bird species listed as Special Conservation Interests for this SPA".

As defined in the Habitat's Directive, the favourable conservation status of a habitat is achieved when:

- Its natural range and area it covers within that range is stable or increasing;
- The specific structure and functions which are necessary for its long-term maintenance exist and are likely to continue to exist for the foreseeable future;

The favourable conservation status of a species is achieved when:

- The population dynamics data on the species concerned indicate that it is maintaining itself on a long-term basis as a viable component of its natural habitats;
- The natural range of the species is neither being reduced nor is likely to be reduced for the foreseeable future;
- There is, and will probably continue to be, a sufficiently large habitat to maintain its populations on a long-term basis.

Where site-specific conservation objectives (SSCOs) have been prepared for a European site, these include a series of specific attributes and targets against which effects on conservation condition, or integrity, can be measured. Where potential significant effects are identified, then these SSCOs should be considered in detail.

## 3 SCREENING

## 3.1 DEVELOPMENT DESCRIPTION

Pursuant to the requirements of Section 179A of the Planning and Development Regulations, 2023, Leitrim County Council proposes to carry out a development of 18 Social Housing Units in Kilboderry, Carrick on Shannon. The proposed development will consist of the construction of 18 no. fully serviced residential units consisting of 12 no. 2 bedroom dwellings (in 2 No. terraced blocks) and 6 no. 1 bedroom apartments (in 2 No. blocks). Planning also pertains to connections to existing foul main, watermain and surface water discharge, landscaped open space and all ancillary and associated works. An extract from the planning drawings submitted is shown in Figure 1.



Figure 1 – Extract from Planning Drawings (As Prepared by WGG Architects)

## Wastewater Treatment

Waste water from the development will be directed to the Carrick-on-Shannon Waste Water Treatment works, which is fully licensed by the EPA (Reg No. Do154-o1).

## Surface Water Treatment

Surface water from the site will be directed into the local public sewer.

## 3.2 SITE LOCATION AND SURROUNDING ENVIRONMENT

The application site is located on the north-eastern outskirts of Carrick-on-Shannon town, approximately 1.3km north-east of the town centre. Access to the site will be via the creation of an entrance that is just off a local, third-class road (Summerhill Road). The site is bounded to the south-east by this road, to the south-west by a residential estate, to the north-east by a single, residential dwelling site and to the north-west by agricultural land.

The predominant land-use surrounding the site consists of the urban fabric of Carrick-on-Shannon town (residential, industrial, commercial and amenity areas) whilst agriculture is the dominant land-use on lands on the outskirts of Carrick-on-Shannon and to the north and south of the site. The main habitats surrounding the site include buildings and artificial surfaces, amenity grasslands and gardens, scattered trees, hedgerows and treelines. Outside of the urban areas, improved agricultural grasslands and wet grassland are the dominant habitats.

Site location maps are shown in Figures 2 and 3.

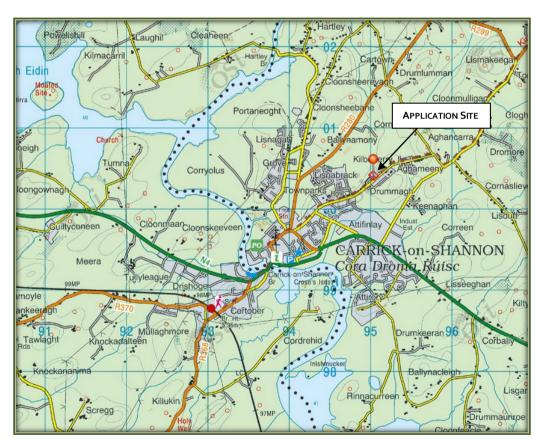


Figure 2 - Site Location Map (Pinned)



Figure 3 - Site Location Map. Site Outlined in Red, Landholding Outlined in Blue

## **HABITATS WITHIN THE SITE**

The application site does not lie within or adjacent to any area that has been designated for nature conservation purposes. The application site consists of a field that is currently being used for agricultural purposes. The dominant habitat within it is improved agricultural grassland, that is generally well drained throughout. Within the grass sward, typical broadleaved plants were noted, including clover *Trifolium* sp., ribwort plantain *Plantago lanceolata*, ragwort *Jacobaea vulgaris* and creeping buttercup *Ranunculus repens*.

The field boundary to the south-west consists of a hedgerow and species including ash Fraxinus excelsior, sycamore Acer pseudoplantatus, bramble Rubus fruticosus and blackthorn Prunus spinosa were noted. The north-eastern boundary consists of a treeline and ash, hawthorn Crataegus monogyna, bramble and blackthorn were observed to be common. The south-eastern (roadside) boundary consists of a wall, and the north-western boundary consists of a fence. An aerial photograph of the site is shown in Figure 4 and photographs taken from the application site are presented in Figures 5.

The site was walked and examined for the presence of invasive species (Third Schedule). No invasive species were recorded on the site.

#### PROTECTED SPECIES

An examination of the website of the National Biodiversity Data Centre, revealed that there are no records for the presence of any protected mammal species from within the relevant 1km square (G9500) of this proposed development.

No evidence of the use of the site by any protected mammal species was observed on the day of the site survey. However, there are a number of mature trees along the north-eastern site boundary, and these trees could have bat roost potential.

#### WATER FEATURES AND QUALITY

The application site is located within the Upper Shannon Hydrometric Area (26), Catchment (26C), Sub-Catchment (030) and Sub-Basin (060). There are no drains or streams within or adjacent to the application site. The Attifinlay Stream is 396m south of the application site. This stream flows towards the River Shannon, which is 1.1km south of the application site. There is no connectivity between the site and the Attifinlay Stream or any other watercourse.

The EPA have defined the ecological status of the Attifinlay Stream and the River Shannon at points upstream and downstream of Carrick on Shannon as poor. Under the requirements of the Water Framework Directive, this is unsatisfactory and this status must be improved to good status.



Figure 4 – Aerial Photograph of the Site and its Surrounding Habitats



Figure 5a – Agricultural Grassland within the Site. Treeline in Background



Figure 5b – Looking Towards the Northern Corner of the Site



Figure 5c – Hedgerow Along the South-West




Figure 5d – Treeline Along the North-East

## 3.3 NATURA 2000 SITES IDENTIFIED

In accordance with the guidelines issued by the Department of the Environment and Local Government, a list of Natura 2000 sites within 15km of the proposed development have been identified and described according to their site synopses, qualifying interests and conservation objectives. In addition, any other sites further than this, but potentially within its zone of interest were also considered. The zone of impact may be determined by an assessment of the connectivity between the application site and the designated areas by virtue of hydrological connectivity, atmospheric emissions, flight paths, ecological corridors etc.

For significant effects to arise, there must be a potential impact facilitated by having a source, i.e., the proposed development and activities arising out of its construction or operation, a receptor, i.e., the European site and its qualifying interests and a subsequent pathway or connectivity between the source and receptor, e.g., a water course. The likelihood for significant effects on the European site will largely depend on the characteristics of the source (e.g., nature and scale of the construction works), the characteristics of the existing pathway and the characteristics of the receptor, e.g., the sensitivities of the Qualifying Interests (habitats or species) to changes in water quality.

There are no Natura 2000 designated sites within 15km of the application site. There are two sites downstream of the River Shannon in Carrick-on-Shannon. These designated areas and their closest points to the proposed development site are summarised in Table 1 and a map showing their locations relative to the application site is shown in Figure 6. A full description of these sites can be read on the website of the National Parks and Wildlife Service (npws.ie).

Site Name & Code	Distance	Special Conservation Interests	Screened In /Out
Lough Forbes SAC 001818	19.2km south-east / 34km downstream of Carrick-on- Shannon	<ul> <li>Natural eutrophic lakes with Magnopotamion or Hydrocharition-type vegetation</li> <li>Active raised bogs</li> <li>Degraded raised bogs still capable of natural regeneration</li> <li>Depressions on peat substrates of the Rhynchosporion</li> <li>Alluvial forests with Alnus glutinosa and Fraxinus excelsior</li> </ul>	Screened Out - Potential significant effects arising from the construction and operation of the proposed development will not arise as there are no source – pathway – receptor linkages between the application site and this SAC.

Ballykenny Ballykenny Bog SPA 004101	21.5km south-east / 34km downstream of Carrick-on- Shannon	Greenland White-fronted Goose (Anser albifrons flavirostris)	Screened Out - Potential significant effects arising from the construction and operation of the proposed development will not arise as there are no source – pathway – receptor linkages between the application site and this SPA.
---	---	--	---

Table 1 – Natura 2000 Sites Within 15km or Hydrologically Connected to Carrick-on-Shannon.

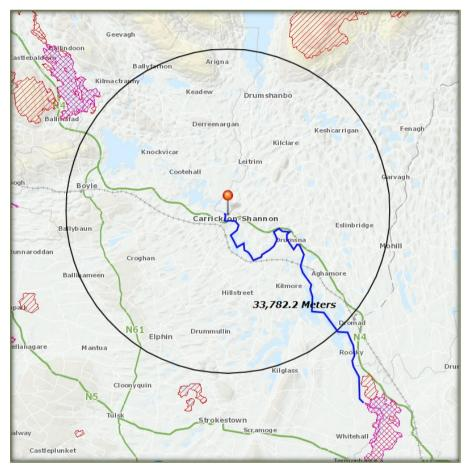


Figure 6 – The Application Site (Pinned) in relation to the Natura 2000 Sites. SACs – Red Hatching; SPAs – Pink Hatching.

#### 3.4 IMPACT ASSESSMENT

The potential impacts of the proposed development on the Natura 2000 sites identified above are described below.

Describe the individual elements of the project (either alone or in combination with other plans or projects) likely to give rise to impacts on nearby Natura 2000 site:

The construction and operation of the proposed development at Kilboderry will have no significant effects upon the designated sites identified. There are no individual elements of the proposed project that are likely to give rise to negative impacts on these aforementioned sites. There will be no direct, indirect or cumulative impacts upon any designated site arising from the construction or operation of the proposed development. There is no hydrological connectivity between the application site and this European sites identified, therefore significant effects can be ruled out.

Describe any likely direct, indirect or secondary impacts of the project (either alone or in combination with other plans or projects) on the nearby Natura 2000 sites by virtue of:

**Size and scale:** Given the small size and scale of the development in relation to the overall size of the designated sites identified, the likelihood of any direct, indirect or cumulative impacts on these designated sites arising from the construction and operation of the proposed development is low.

**Land-take:** There will be no land-take from any designated site. There will be no interference with the boundaries of any designated site.

Distance from Natura 2000 site or key features of the site: There are no sites within 15km of the application site. Lough Forbes SAC and the Ballykenny-Fishersotwn Bog SPA are approximately 34km downstream of Carrick-on-Shannon, but they are not directly hydrologically connected to the site.

**Resource requirements (water abstraction etc.):** No resources will be taken from any Natura 2000 site and there are no resource requirements that will impact upon any designated site.

**Emissions:** Neither the construction nor the operation of the proposed development will result in any direct emissions to any SAC or SPA. There will be no run-off from the site directly to any SAC or SPA. There are no watercourses on site therefore there are no source-pathway-receptor linkages between the application site and the SAC / SPA. It can be concluded that there will be no significant effects upon any designated site arising from emissions from the proposed development.

**Excavation requirements:** Excavated material from the construction will be used on site. Any remaining will be disposed of in a responsible manner in a licensed facility away from any designated sites.

**Transportation requirements**: There will be no additional transportation requirements resulting from the proposed development and associated works that will have any impact upon the Natura

2000 sites identified.

In-Combination / Cumulative Impacts: The proposed application was considered in combination with other developments or proposed developments in the Carrick-on-Shannon area. A number of other developments (domestic / commercial) have been granted planning permission in the preceding five years. Any future individual application that has the potential to impact upon a Natura 2000 site will be subject to Appropriate Assessment as required under Articles 6(3) of the Habitats Directive. All planning applications in Co. Leitrim that are within 15km of any designated site must be screened by the applicant for Appropriate Assessment. The proposed development will have no impacts upon any designated site when it is considered in-combination with other developments that have been properly screened for AA or where mitigation has been carried out as part of an NIS.

**Duration of construction, operation, decommissioning etc:** Once construction begins, it should be complete within one to two years. Operation of the site will be ongoing.

## Describe any likely changes to the nearby Natura 2000 sites arising as a result of:

**Reduction of habitat area:** The proposed development lies outside the boundaries of the Natura 2000 sites identified in Section 3.3. There will be no reduction of designated habitat area within any SAC or SPA. There will be no impacts upon the habitat qualifying interests of the designated sites. There will be no interference with the boundaries of any designated site. There will be no loss of any undesignated habitat of biodiversity value within the site.

**Disturbance to key species:** There will be no direct disturbance to any species listed in Annex I of the Birds Directive or Annex II of the Habitats Directive.

**Habitat or species fragmentation:** There will be no habitat or species fragmentation within any SAC or SPA. No ecological corridors between the proposed site and the Natura 2000 sites identified will be damaged or destroyed.

Reduction in species density: There will be no reduction in species density within the SAC and SPA.

Changes in key indicators of conservation value (water quality etc.): There will be no negative impacts upon surface or ground water quality within the SAC or SPA. There will be no negative impacts upon the water quality in any designated site or any watercourse leading to any designated site.

## Describe any likely impacts on the nearby Natura 2000 sites as a whole in terms of:

Interference with the key relationships that define the structure or function of the site: It is not considered likely that there will be any impacts on the key relationships that define the structure or function of the Natura 2000 sites identified.

Provide indicators of significance as a result of the identification of effects set out above in terms of:

Loss - Estimated percentage of lost area of habitat: None

Fragmentation: None

Disruption & disturbance: None

Change to key elements of the site (e.g. water quality etc.): None

# 3.5 FINDING OF NO SIGNIFICANT EFFECTS

Finding of No Significant Effects Report Matrix				
Name of project	A Proposed Residential Development at Kilboderry, Carrick-on-Shannon, Co. Leitrim (Under Section 179A Social Housing Development)			
Name and location of Natura 2000 site	There are no sites within 15km of the application site. There is no hydrological connectivity between the application site and any designated area.			
Description of project	A Residential Development			
Is the project directly connected with or necessary to the management of the site?	No			
Are there other projects or plans that together with project being assessed could affect the site?	No			
The Assessment of Significance of Effects				
Describe how the project is likely to affect the Natura 2000 site	Having regard to the location, nature and scale of the proposed development, it is considered that there is no potential for significant effects either from the proposed development on its own or in combination with other plans and projects.			
Explain why these effects are not considered significant	Not applicable as there is no potential for negative impacts			
Describe how the project is likely to affect species designated under Annex II of the Habitats Directive.	No impacts likely			
Data Collected to Carry out the Assessment				
Who carried out the assessment	Noreen McLoughlin, MSC, MCIEEM. Consultant Ecologist			
Sources of data	NPWS, EPA, National Biodiversity Data Centre, Leitrim County Council			
Level of assessment completed	Stage1 Appropriate Assessment Screening			
Where can the full results of the assessment be accessed and viewed	Full results included			

## 4 APPROPRIATE ASSESSMENT CONCLUSION

In accordance with Article 6(3) of the Habitats Directive, the relevant case law, established best practice and the precautionary principle, this AA Screening Report has examined the details of the project in relation to the relevant Natura 2000 sites within 15km of the application site.

At this stage of the AA process, it is for the competent authority, i.e., Leitrim County Council, to carry out the screening for AA and to reach one of the following determinations:

- a) AA of the proposed development is required if it cannot be excluded, on the basis of objective information, that the proposed development, individually or in combination with other plans or projects, will not have a significant effect on any European sites;
- b) AA of the proposed development is not required if it can be excluded, on the basis of objective information, that the proposed development, individually or in combination with other plans or projects, will not have a significant effect on any European sites.

It is of the opinion of the author that an AA of the proposed development is not required as it can be excluded, on the basis of objective information provided in this report, that the proposed development, individually or in combination with other plans or projects, will not have a significant effect on any European sites. Therefore, this proposed project does not need to proceed to Stage II of the Appropriate Assessment Process, i.e., a Natura Impact Statement (NIS).

Noreen McLoughlin, MSc, MCIEEM. Ecologist.

Noncen Mc Loughlin

(PI Insurance details available on request)